

Developing a Distributed Oceanographic Match-up Service

Shawn R. Smith (FSU), Thomas Huang (JPL), Steve Worley (NCAR), Vardis Tsontos (JPL), Benjamin Holt (JPL), and Mark A. Bourassa (FSU)

Earth Science Technology Forum 2016, Annapolis, MD









- Goal: To develop a distributed data service (a.k.a DOMS) to match satellite and in situ marine observations to support platform comparisons, cross-calibration, validation, and quality control
- Prototype is in development
 - Target for completion early 2017
 - Test version hopefully available by July 2016







Overview

Users will be able to select a region, time period, and variable (SST, salinity, winds) from a select subset of satellite and in situ data sets. They will receive matched data along with complementary metadata to support their research goals.

Users

Satellite Data

The Physical Oceanography **Distributed Active Archive** Center (PO.DAAC) is the premier data center for NASA satellite measurements focused on ocean surface topography (OST), sea surface temperature (SST), ocean winds, sea surface salinity (SSS), gravity, ocean circulation and sea ice.

Distributed Oceanographic Match-up Service

0 Μ S

Field Experiments

Salinity Processes in the Upper Ocean Regional Study (SPURS) is a pair of oceanographic field experiments addressing the essential role of the ocean in the global water cycle using a plethora of in situ oceanographic equipment and technology, including research ships, floats, drifters, autonomous gliders and moorings.



D

Ship Data

The Shipboard Automated Meteorological and Oceanographic System (SAMOS) initiative provides routine access to accurate, high-quality marine meteorological and nearsurface oceanographic observations from research vessels. Variables include SST, SLP, winds and air temperature,

Surface Marine Data

The National Center for Atmospheric Research (NCAR) hosts the International **Comprehensive Ocean-**Atmospheric Data Set, the

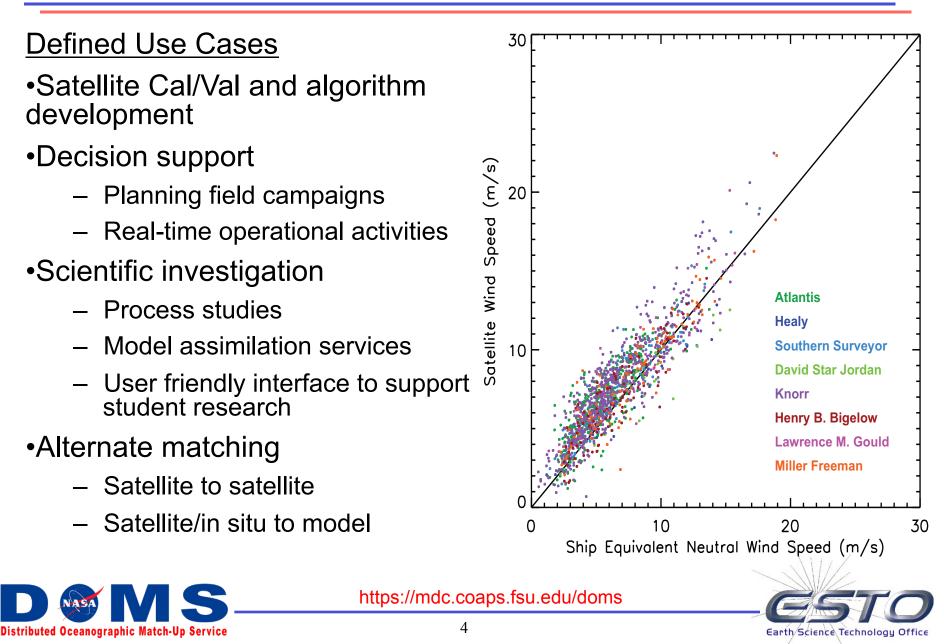


most comprehensive archive of global marine surface climate observations available. Variables include SST, SLP, air temperature, wind speed, cloud amount, and others.





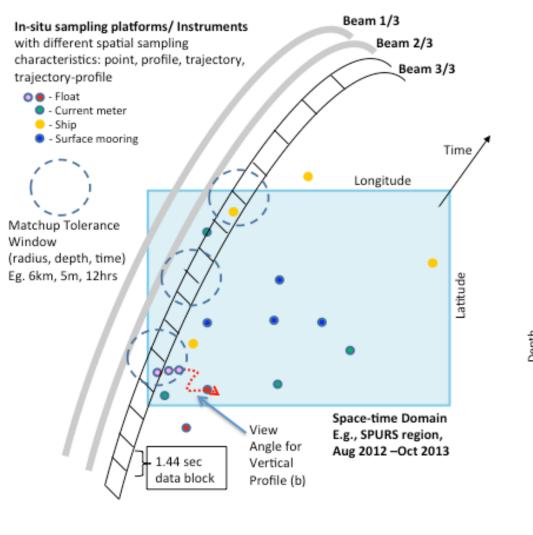






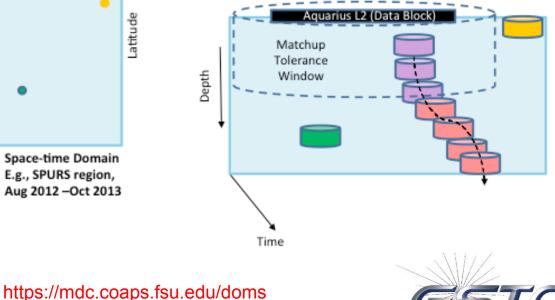
In situ to Satellite Data Matching

Horizontal/Top-Down View



- Example of data matching for Aquarius swath data
- Input space-time domain (including depth) and tolerance window
- Return only matches within criteria

Vertical Profile View



Earth Science Technology Office

Distributed Oceanographic Match-Up Service

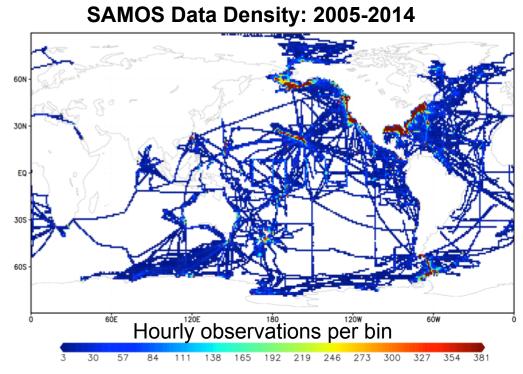


In situ data: SAMOS

- Shipboard Automated Meteorological and Oceanographic System (SAMOS) initiative provides high-quality underway data from research vessels.
- Hosted at FSU/COAPS.
- ~30 vessels participating in FY2014
 - Vessels operated by WHOI, SIO, UH, UW, BIOS, NOAA, USCG, USAP, IMOS, SO, LUMCON
 - ~30-40K one-minute observations/month/vessel



Distributed Oceanographic Match-Up Service



- Data include routine navigation (position, course, heading, speed), meteorology (wind, air temperature, humidity, pressure, rainfall, radiation), and oceanography (sea temperature and salinity).
- All data undergo scientific quality control.



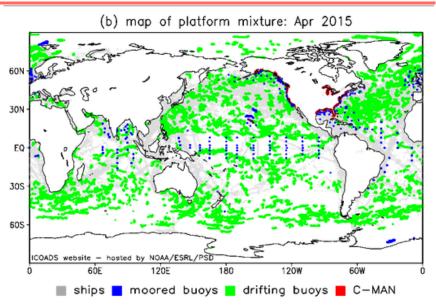


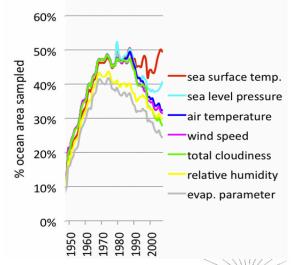
ICOADS Release 3.0

•Global coverage from ocean observing systems

- Approximately 3M records per month
- VOS and R/V mainly from WOD and GOSUD
- Moored buoys: GTMBA and national systems
- Drifting buoys: surface and ARGO
- Percent of ocean coverage per year varies by parameter
- •Updated monthly with NCEP + NCDC GTS data streams
- •Each record has UID and observing system tracking metadata
- •Salinity added as a new parameter

Note: Illustrative figures are produced from Release 2.5, the current operational archive





Earth Science Technology Office





In situ data: SPURS-1

- NASA-funded oceanographic field campaign and science salinity process study in the North Atlantic maximum salinity region (2012-13).
- <u>AIM</u>:

Distributed Oceanographic

- Elucidate key mechanisms responsible for near-surface salinity variations

Dates

Quantify the relative significance of circulation, evaporation, precipitation over a range of scales over the open ocean.

6-Sep - 9-Oct-2012

16-Aug - 13-Sep-2012 France

15-Mar - 15-Apr-2013 US

19-Sep - 13-Oct-2013 US

14-Mar - 10-Apr-2013

Chief Scientist

Reverdin

Schmitt

Schmitt

Fratantoni

Font

Country

US

Spain

- Surface Salinity observations valuable for Aquarius/SAC-D Cal/Val
- Field campaign
 - Series of 5 cruises

Jet Propulsion Laboratory

Advanced sampling technologies deployed in a nested design

Ship (cruise #)

Thalassa

Knorr (209)


Sarmiento

Endeavor-1 (522)

Endeavor-2 (533)

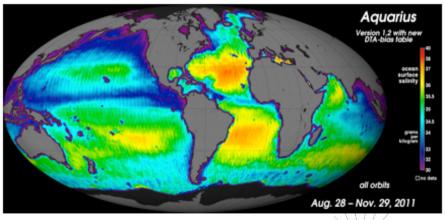
- 900 x 800-mile square study area centered at 25°N, 38°W.
- Natively heterogeneous formats for 15 datasets converted to NODC NetCDF standard by SPURS-DMT
- Archived at the PO.DAAC, Discoverable & Distributed publicly as of 5/11/2015
 - PO.DAAC SPURS Mission Page: http://podaac.jpl.nasa.gov/spurs
 - SPURS-1 Dataset Catalog collection: http://podaac.jpl.nasa.gov/datasetlist? ids=Collections&values=SPURS-l&view=list







- NASA DAACs with Oceanography focus
 - Supports archival/distribution of extensive collection of satellite data
 - Additionally supporting archival of select NASA-funded *in-situ* datasets SPURS-1, SPURS-2, Ocean Melting Greenland (OMG)
 - Datasets discoverable via: Web-portal (https://podaac.jpl.nasa.gov/), NASA ECHO/GCMD, P-WS
 - Data holdings accessible via a range of Tools & Services: ftp, OPeNDAP, W10n, CWS, THREDDS, LAS, HiTIDE, SOTO, etc.
- DOMS will leverage a range satellite products available from PO.DAAC
 - Prototype will use:
 - •SST:
- GHRSST-MODIS-A L2P
- GHRSST-MODIS-T L2P
- L4 MUR-SST
- SSS: L2 Aquarius L2 v3.0Winds: ASCAT L2 25km



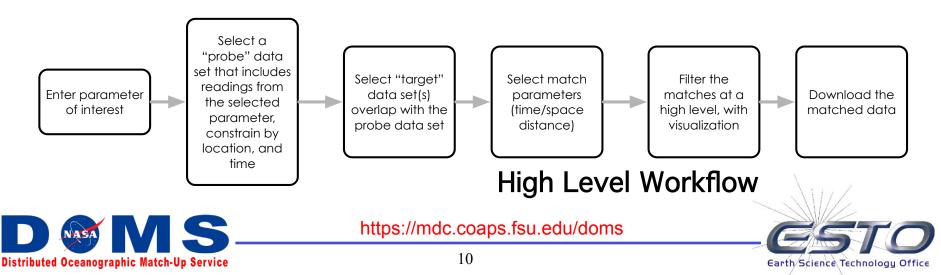








- DOMS will provide a web portal and web services for users to browse and to submit match-up requests interactively.
 - Presently hosted at JPL
 - Interface will allow users to "test" searches by returning metadata only, then follow with full matched dataset
 - Will support flexible filtering and query specification by:
 - Platform, device, parameter, provider
 - Matchup criteria: spatio-temporal domain (in x,y,z,t) and search radii/tolerances)





User Interface Mockups





Distributed Oceanographic Match-Up Service



User Interface Mockups

	Select Match Data Probe Data Target Data Filter MATCH PARAMETERS [Surface Temperature] in [Box Area] [4 Mar 2002] to [29 Jan 2009] vs rarget stuff PLATFORMS AND MISSIONS INCLUDED 20		
	Buoy Ship Satellite SAMOS MUR Aquarius		Data download interface
	DEPTH INCLUDED Per mission vs. total only?		Download Match Data SELECTED MATCH PARAMETERS Edit [Surface Temperature] in [Box Area] [4 Mar 2002] to [29 Jan 2009] matched to [SAMOS, MUR, and Aquarius] (SAMOS, MUR, and Aquarius] Mind Mind Mind Mind Mind Mind Mind Mind
Alternative view of matched data statistics and filter criteria			START MATCH AND DOWNLOA press this button and it animates into a card bel PENDING DATA MATCHES
		T A A A A A A A A A A A A A A A A A A A	Sea Surface Wind



4 minutes remaining...

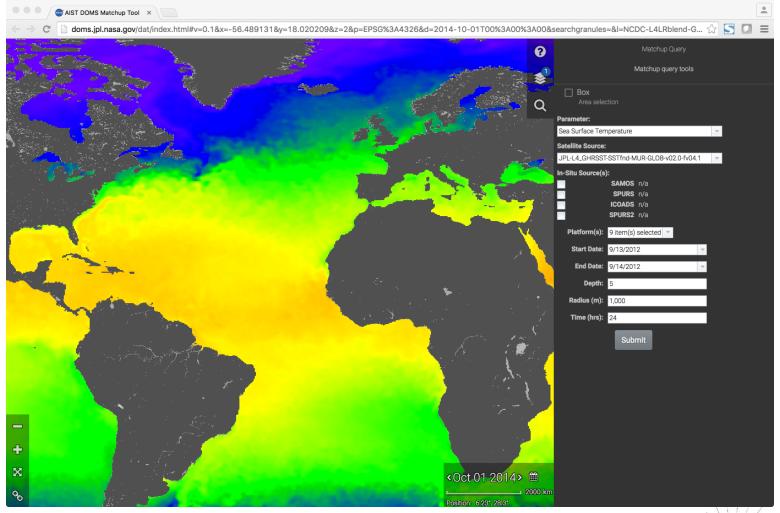
SAMOS matched to Aquarius, MODIS





Dynamic Matchup – UI Alpha

High resolution data visualization



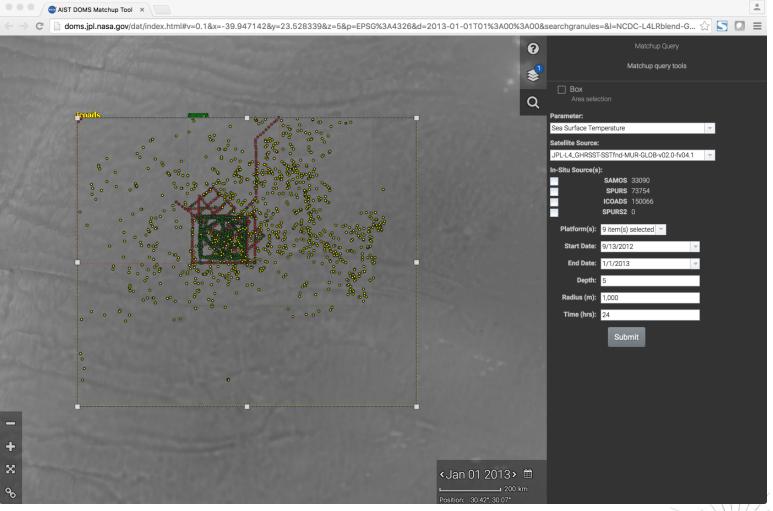






Dynamic Matchup – UI Alpha

Initial match according to user initial selection









Dynamic Matchup – Ul Alpha

SST matchup with SPURS

C 🗋 doms.jpl.nas					6		&l=NCDC-L4LRblend-G 숫 💽
- goads	III 💷 🕹	, 1					
	Source	Time	Lat	Lon	Depth (m)	SST (c)	
	* spurs	2012-09-15 14:50:19	24.787	-37.750	4.570	27.508	v02.0-fv04.1 -
	* spurs	2012-12-25 07:29:35	24.448	-36.245	3.974	23.965	
	* spurs	2012-09-15 14:50:19	24.787	-37.750	4.769	27.506	
	* spurs	2012-11-15 07:31:11	24.193	-36.821	3.974	24.689	
	* spurs	2012-09-20 20:07:58	25.005	-37.790	3.974	27.623	
	* spurs	2012-09-20 20:07:58	25.005	-37.790	2.881	27.626	
	* spurs	2012-09-29 08:29:43	25.153	-37.739	3.974	27.413	
	* spurs	2012-09-15 14:50:19	24.787	-37.750	4.670	27.505	
		2012-09-15	04 707	07 750	1 0 0 0	07.505	
				Close			
		0					
					Jan 01 2013> 🛍		







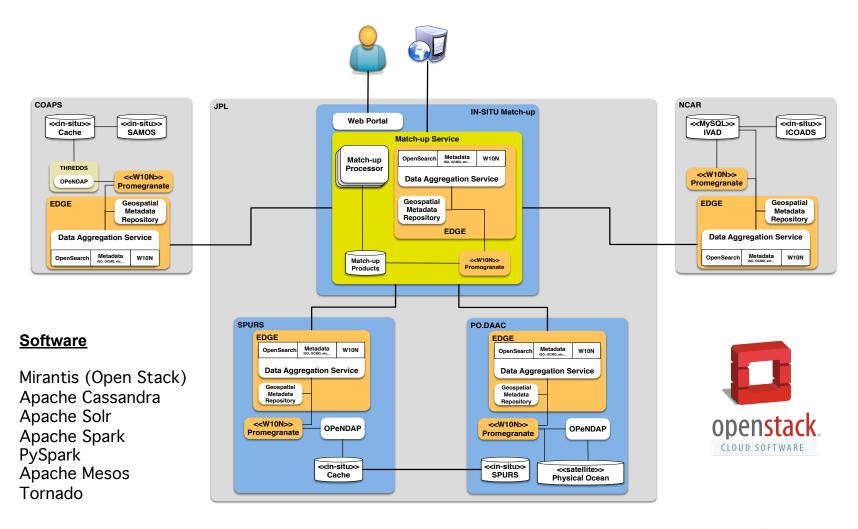
- Each data host (JPL, FSU, NCAR) implemented
 - Apache Solr
 - Used to index data and metadata for common parameters to support search and discovery
 - Index content populated from different backend technology at each host (e.g., MySQL, THREDDS, NoSQL)
 - EDGE
 - Manages queries from central DOMS user interface at JPL to distributed data hosts
- Matching algorithm
 - Hosted by DOMS server at JPL
 - Applies user-specified tolerance criteria to identify "matched" data pairs
 - Returns all pairs for that fall within the space-time tolerance window around each satellite or in-situ value







High-Level Architecture



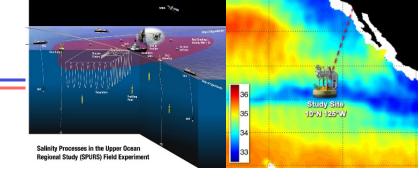






Looking forward

Supporting SPURS-2 campaign http://spurs2.jpl.nasa.gov/



- JPL group briefed the SPURS data management team (DMT) on DOMS capabilities and provided live demos of functionality
- •Two uses for DOMS that can support the field campaign have been jointly identified:
 - Daily in situ and satellite data aggregation and subsetting to provide integrated data extractions for the SPURS2 domain
 - Create daily matchups of available SPURS2 in-situ streams and SST, SMAP-SSS, and/or surface wind satellite data
- •SPURS2 data feeds have been identified (ARGO,TAO mooring, drifters) and sample data ingested into DOMS
- •Next Steps for DOMS partners and DMT:
 - Establish a standard set of DOMS web-service queries to be executed during the field campaign
 - Ingest JPL SMAP-SSS L2 satellite data & in-situ sample Glider data into DOMS
 - DMT to test and provide further feedback on the DOMS system







- In 2016 we will continue development of prototype
 - Demonstrations at upcoming meetings (ESIP summer, International Marine Data Information System, AGU)
 - Benchmark and stress testing
 - Documentation
- DOMS will participate in ESIP TRL Testbed from July-Dec 2016
 - Review criteria and team still TBD
 - Goal to provide DOMS team with external review of user experience and assessment of potential for adoption/infusion of DOMS into other programs/ agencies







- A team from FSU, NCAR, and JPL is developing a distributed web portal/service to match in situ and satellite observations
- Prototype will be completed late 2016/early 2017
- Present focus is on
 - User interface (both GUI and web services)
 - Optimizing matching algorithm
 - Testing and reviewing system implementation and operation
 - Expanding application beyond initial cal/val focus







Questions?

Development of DOMS is funded by NASA ESTO via the AIST program under grants to FSU (NNX15AE29G), NCAR (NNX15AG22G), and JPL.

Disclaimer: Any opinions, findings, and conclusions or recommendations provided are those of the contributors to the DOMS project and do not necessarily reflect the views of NASA.





